Financial Number: 419251-1-52-01, 02, 03 **Project Length:** 3.142 miles Project Limits: State Road (SR) 710/Beeline Highway from Northlake Boulevard to SR 708/Blue Heron Boulevard and Florida's Turnpike bridge over SR 710/Beeline Highway Start Date: March 18, 2024 Completion Date: Late 2029 **Contractor:** The deMoya Group Asphalt Group Joint Venture Estimated Construction Cost: \$148.2 million **Scope of Work:** Project improvements consist of widening SR 710/Beeline Highway from Northlake Boulevard to SR 708/Blue Heron Boulevard from 4 lanes to 6 lanes, replacing and widening the Florida's Turnpike bridge over SR 710/Beeline Highway, constructing an at-grade partial Continuous Flow Intersection (CFI) at the intersection of SR 710/Beeline Highway and Northlake Boulevard, adding sidewalks and bicycle lanes on both sides of SR 710/Beeline Highway, upgrading railroad crossings, drainage, signage, lighting, signalization and pavement markings throughout project limits, and upgrading Intelligent Transportation System (ITS).




PROJECT SNAPSHOT Percentage complete: 14% Current activities:

- A lane width reduction on the eastbound SR 710/Beeline Highway lanes from just east of the Turnpike to Haverhill Road is in place to safely facilitate roadway construction
- Drainage activities ongoing on the east side of Blue Heron Blvd and the swale between Blue Heron Blvd and Military Trail
- Median paving ongoing on Beeline Highway and Blue Heron Boulevard
- Reshaping and expansion of the pond at the SR 710/Beeline Highway & Jog Road intersection (this expanded pond is part of the new drainage system being installed under this contract)
- Placement of concrete for the cast-in-place wall ongoing
- Clearing and grubbing on the west side of southbound Turnpike from the SR 710/ Beeline Highway exit ramp
- Median clearing on Florida's Turnpike south of the bridge over the SR 710/Beeline Highway








BEELINE HIGHWAY WESTBOUND LANES SHIFTED FOR DRAINAGE/ROADWAY WIDENING



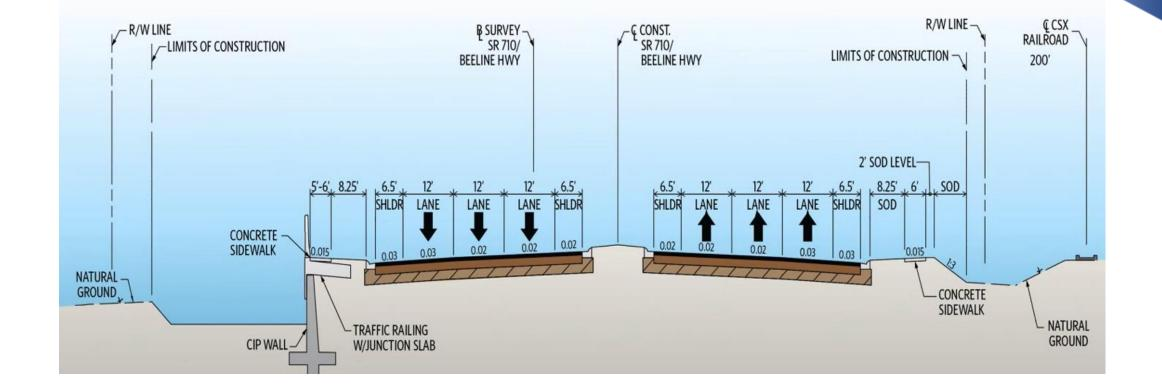


BEELINE HIGHWAY AT HAVERHILL ROAD INTERSECTION





BEELINE HIGHWAY WESTBOUND SHOULDER – WALL CONSTRUCTION



BEELINE HIGHWAY TYPICAL SECTION






POND EXCAVATION – WEST OF FLORIDA'S TURNPIKE





BEELINE HIGHWAY AT JOG ROAD INTERSECTION






BEELINE HIGHWAY AT NORTHLAKE BOULEVARD INTERSECTION

SR 710/BEELINE HIGHWAY: TRAFFIC SHIFT





SR 710/BEELINE HIGHWAY: PARTIAL CFI









Questions?

<u>mpollock@corradino.com</u> 561.214.5065 <u>www.d4fdot.com</u>

